
Israel—through the binoculars of a Palestinian intelligence officer






Site of photography - just east of the Palestinian-Arab villages of Rantis & Al-Lubban





Ben Gurion, Israel's only international airport – as seen from just east of the Palestinian-Arab villages of Rantis & Al-Lubban (see buildings in foreground) showing new control tower, the passenger terminal and planes docking for embarkation/ disembarkation.





Ben Gurion, Israel's only international airport – as seen from just east of the Palestinian-Arab villages of Rantis & Al-Lubban (see buildings in foreground) showing new control tower, the passenger terminal, the duty free stores and planes docking for embarkation/ disembarkation.






Ben Gurion, Israel's only international airport – as seen from just east of the Palestinian-Arab villages of Rantis & Al-Lubban (see buildings in foreground) showing numerous civilian planes on the runway.





Ben Gurion, Israel's only international airport – as seen from just east of the Palestinian-Arab villages of Rantis & Al-Lubban (see buildings in foreground) showing numerous civilian planes on the runway.





A plane taking off from Ben Gurion, Israel's only international airport – as seen from just east of the Palestinian-Arab villages of Rantis & Al-Lubban.






Arkia airliner taking off from Ben Gurion airport – taken from just east of the Palestinian-Arab villages of Rantis & Al-Lubban. (Camera: Canon 7D Mark with Sigma Sport 150/600 lens.)






Tel Aviv sky-line showing the iconic <u>Azrieli</u> high-rise complex, adjacent to the Ministry of Defense and IDF's GHQ, the trans-Tel Aviv <u>Ayalon Highway</u> and the busy <u>HaShalom railway station</u>; also seen is <u>Kirya (Ha-Yovel) Tower</u>, with 28 of its 42 floors occupied by government offices, and the nearby <u>Azrieli Sarona Tower</u>, the tallest building in Tel Aviv – as seen from just east of the Palestinian-Arab villages of Rantis & Al-Lubban.





Tel Aviv sky-line showing the iconic <u>Azrieli</u> high-rise complex, adjacent to the Ministry of Defense and IDF's GHQ, the trans-Tel Aviv <u>Ayalon Highway</u> and the busy <u>HaShalom railway station</u>; also seen is <u>Kirya (Ha-Yovel) Tower</u>, with 28 of its 42 floors occupied by government offices, and the nearby <u>Azrieli Sarona Tower</u>, the tallest building in Tel Aviv – as seen from just east of the Palestinian-Arab villages of Rantis & Al-Lubban.



Tel Aviv sky-line showing the the luxury apartment complex Park Tsameret, adjacent to trans Tel Aviv (Ayalon) highway and the busy Savidor Central railway station – as seen from just east of the Palestinian-Arab villages of Rantis & Al-Lubban.





Tel Aviv sky-line showing the the luxury apartment complex Park Tsameret, adjacent to trans Tel Aviv (Ayalon) highway and the busy Savidor Central railway station – as seen from just east of the Palestinian-Arab villages of Rantis & Al-Lubban.



North Tel Aviv, Ramat Gan, Bnei Brak sky-line showing the Reading Power Station chimney adjacent to the Tel Aviv-port recreation area, and the 4 BSR Towers ,which house many upmarket law firms, medical facilities, hi-tech offices and numeous busy restaurants— as seen from just east of the Palestinian-Arab villages of Rantis & Al-Lubban.



Proximity of envisaged Palestinian state to the trans-Israel highway